REGIONAL DISTRICT OF NANAIMO

SPECIAL ELECTORAL AREA PLANNING COMMITTEE TUESDAY, JULY 22, 2008 6:30 PM

(RDN Board Chambers)

AGENDA

P	Δ	C	ES
	-		

CALL TO ORDER

DELEGATIONS

PLANNING

DEVELOPMENT PERMIT APPLICATIONS

2-7

Development Variance Permit Application No. 09810 – J & C Biggs (BC Auto Wrecking)/Carolyn Jahnke – Schoolhouse & Balsam Roads – Area A.

OTHER

8-29

Electoral Arca 'A' Official Community Plan Review - Terms of Reference.

30-46

Electoral Area 'H' Village Planning Project – Terms of Reference.

ADDENDUM

BUSINESS ARISING FROM DELEGATIONS OR COMMUNICATIONS

NEW BUSINESS

IN CAMERA

ADJOURNMENT



			· ``	
	RDN	REPORT	(A)	
· · · · · · · · · · · · · · · · · · ·	CADA	APPROVAL	$Q_{N_{0}}$	
EA₽		Special	Julya	1/09
cow			0 1	, , ,
•	JUL	1 4 2008		
CHA				
BOARD				

MEMORANDUM

TO:

Geoff Garbutt

DATE:

July 14, 2008

Manager of Current Planning

FROM:

Angela Mays

FILE:

3090 30 90810

Planning Technician

SUBJECT:

Development Variance Permit Application No. 90810

Owners/Agent: J & C Biggs (BC Auto Wrecking) / Carolyn Jahnke

Electoral Area 'A' -Schoolhouse & Balsam Roads

PURPOSE

To consider an application for a Development Variance Permit to vary the landscape buffer width and front lot line setback for parking spaces on property in Electoral Area 'A'.

BACKGROUND

The subject properties, legally described as Lots 2 and 6, Both of Section 12, Range 7, Cranberry District, Plan 27070 are located adjacent to Schoolhouse and Balsam Roads in Electoral Area 'A' (see Attachment No. 1 for location of the subject property).

The subject properties are surrounded on all sides by industrial zoned properties and are bounded by Schoolhouse Road to the west and Balsam Road to the east.

The subject properties, which have a combined area of 1.6 ha in size, are zoned Industrial 5 (IN5) pursuant to "Regional District of Nanaimo Land Use and Subdivision Bylaw No. 500, 1987". The parcels are designated within the following development permit areas pursuant to the "Regional District of Nanaimo Electoral Area 'A' Official Community Plan Bylaw No. 1240, 2001":

- South Wellington Development Permit Area for the form and character of commercial and industrial development. Development Permit No. 60655 was issued by the delegation authority on December 22, 2008 for the construction of an industrial building with site improvements to replace a shop and office building that was previously destroyed by fire. At the time of issuance there were no variances associated with this development permit. As the development is now constructed, the request for variances is being considered by way of a development variance permit process.
- Fish Habitat Protection Development Permit Area for purposes of protecting riparian areas for the
 protection of fish habitat. As there are no streams on or within 30 metres of the subject parcels,
 Therefore, a development permit is not required.

The applicants business; BC Auto Wrecking, is in full compliance with the BC Vehicle Dismantling and Recycling Industry Environmental Regulation 200/2007.

The development is serviced by a private water well and a private septic disposal system. The subject parcels are situated within a RDN Building Services Area.

Requested Variances

The applicants are requesting to vary the minimum landscape buffer width and the minimum setback requirement to accommodate 9 of the 12 off-street parking spaces (see Schedule No. 1 for requested variances). It is noted that the off-street parking area and landscaping have been constructed.

ALTERNATIVES

- 1. To approve Development Variance Permit No. 90810 subject to the conditions outlined in Schedule Nos. 1 and 2 and the notification requirements of the *Local Government Act*.
- 2. To deny the variances as requested.

POLICY B1.5

Board Policy B1.5 provides staff with guidelines for reviewing and evaluating Development Variance Permit applications. The policy requires that the potential impacts of the variance are warranted by the need for the variance. The applicants have provided the following information for justifying the requested variances:

- Reducing the landscape buffer width has no impact on the number of trees or plants being planted, has no impact on neighbouring properties, and does not impact the visual buffer from the Trans Canada Highway; and
- Relocating the off-street parking allows for safer and more efficient vehicle movement.

DEVELOPMENT IMPLICATIONS

In the development of the site under Development Permit No. 60655, the applicant realized that it would be difficult to accommodate industrial (delivery) and customer traffic in a safe and efficient manner within the site. As a result, the applicant redesigned the off-street parking area to ensure that vehicle movement for both industrial and customer traffic to accommodate vehicle movements. In order to accommodate the redesigned off-street parking area, the applicant is proposing to reduce the width of the landscape buffer and to locate nine off-street parking spaces within the minimum front lot line setback area. Despite the narrower width of the landscape buffer, there is sufficient area to permit the plantings required as part of Development Permit No. 60655 and still provide a visual screen from Schoolhouse Road and the Trans Canada Highway. The location of the off-street parking spaces will allow for a wider vehicle turning radius within the site, providing a safer off-street parking area. It is also noted that the applicant is proposing additional off-street parking spaces to accommodate customer and staff parking needs (see Schedule No. 2 for off-street parking and landscape buffer area).

It is noted that the applicant has installed an irrigation system within the landscape buffer area and soil depths have been confirmed by staff to be of adequate depth in order to ensure survival of the vegetation. Off-street parking spaces have been installed with curb stops and the landscape buffer has been edged with an asphalt curb for protection of the landscape buffer vegetation.

The requested variances are not expected to negatively impact adjacent property owners, visual impact form the highway or the form and character of the site.

Sustainability Implications

In keeping with the Board's direction, the applicant has submitted the "Sustainable Community Builder Checklist". From a land use perspective, there are no sustainability implications. It is noted that the business involves the recycling of vehicles and conducts its business in accordance with the current Provincial regulation concerning environmental recycling.

PUBLIC CONSULTATION PROCESS

As part of the required public notification process, pursuant to the *Local Government Act*, property owners and tenants located within a 50 metre radius, will receive a direct notice of the proposal, and will have an opportunity to comment on the proposed variance, prior to the Board's consideration of the application.

VOTING - Electoral Area Directors - one vote, except Electoral Area 'B'.

SUMMARY

This is an application for a Development Variance Permit requesting to relax the minimum width requirement for a landscape buffer and to reduce the minimum front lot line setback requirement to accommodate 9 off-street parking spaces on a property located adjacent to Schoolhouse and Balsam Roads in the South Wellington area of Electoral Area 'A'. The applicant has developed the site under a previously issued development permit (No. 60655).

Given that the landscape buffer will provide an adequate visual screen from Schoolhouse Road and the Trans Canada Highway and the redesigned off-street parking area will provide for safer and more efficient vehicle movement within the site and that the proposed variances are in keeping with the current Board Policy for variance applications, staff recommends approval of the requested variances subject to the conditions outlined in Schedule Nos. 1 and 2 of the staff report and subject to notification requirements pursuant to the *Local Government Act*.

RECOMMENDATION

That Development Variance Permit Application No. 90810, submitted by Carolyn Jahnke on behalf J & C Biggs (BC Auto Wrecking) in conjunction with the development of the parcels legally described as Lots 2 and 6, Both of Section 12, Range 7, Cranberry District, Plan 27070, be approved subject to Schedule Nos. 1 and 2 as outlined in the corresponding staff report and to the notification protecture pursuant to the

Local Government Act.

Report Writed

Manager Concurrence

General Manager Concurrence

CAO Concurrence

Schedule No. 1 Development Permit No. 90810 Conditions of Approval / Requested Variances

Conditions of Approval

- 1. The landscape buffer shall be sited in accordance with site plan prepared by prepared by JAG Consulting dated September 25, 2006 (to be attached to as *Schedule No. 2* and forming part of Development Variance permit No. 60810).
- With the exception of the off-street parking area design and the width of the landscape buffer adjacent to Schoolhouse Road, all other conditions set out in Development Permit No. 60655 are applicable.

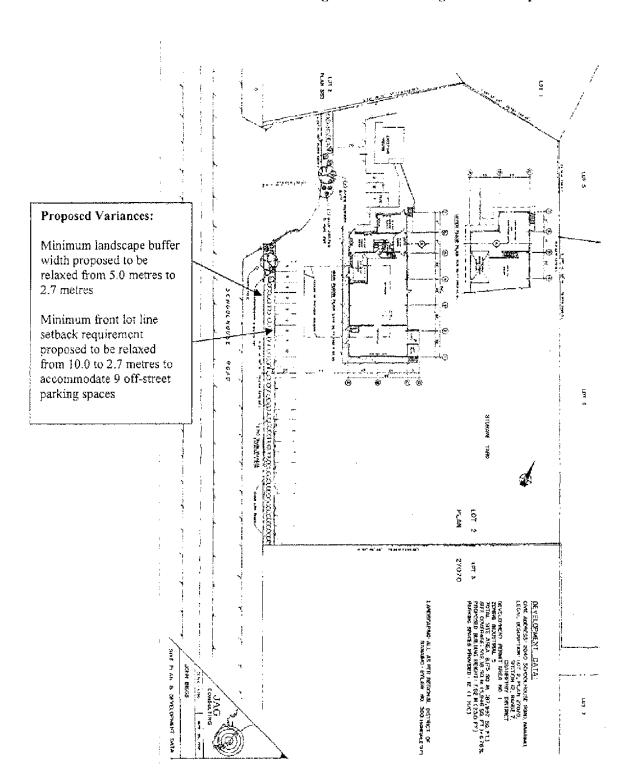
Bylaw No. 500, 1987 - Requested Variances

With respect to the lands, "Regional District of Nanaimo Land Use and Subdivision Bylaw No. 500, 1987," the following variances are proposed:

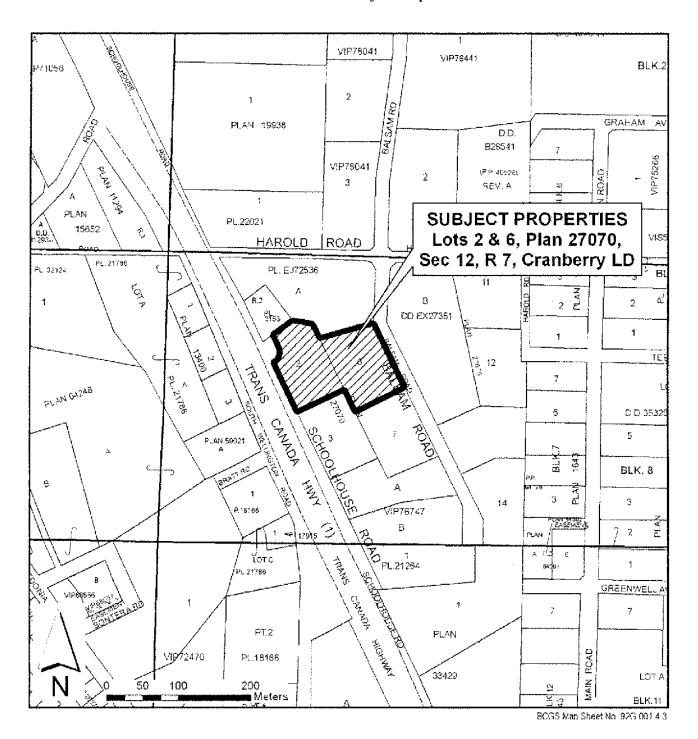
That the minimum setback requirement set out in Section 1.1 b) of Schedule '3B' Off-Street Parking & Loading Spaces be varied from 10.0 to 2.7 metres in order to accommodate nine (9) off-street parking spaces as shown on Schedule No. 2.

That the minimum width requirements set out in Section 3.2 1) of Schedule No. '3F'-Landscaping Regulations and Standards be varied by reducing the minimum landscape buffer width from 5.0 metres to 2.7 metres, as shown on Schedule No. 2.

Schedule No. 2 Site Plan Showing Off-Street Parking and Landscape Buffer



Attachment No. 1 Location of Subject Properties





	R	PN	
CAD (W	GMF&IS	
GMDS		GMR&PS	
GMES		GMTS	
JUL 1 0 2008			
SMCA			
CHAIR		BOARD	
ر	, ,	111	

MEMORANDUM

TO:

Paul Thompson

Manager of Long Range Planning

July 9, 2008

FROM:

Greg Keller

Senior Planner

FILE:

6480-01 EAAR

SUBJECT:

Electoral Area 'A' Official Community Plan Review - Terms of Reference

PURPOSE

To consider the Terms of Reference for the Electoral Area 'A' Official Community Plan (OCP) Review and initiate the Plan review process.

BACKGROUND

The 2008 Planning Department Work Program includes plans to initiate a review of the Official Community Plan in Electoral Area 'A' in 2008. The current OCP in Electoral Area 'A' is the Electoral Area 'A' Official Community Plan (Bylaw No. 1240) which was adopted in 2001. The existing OCP encompasses all of Electoral Area 'A', which currently has a land area of approximately 5,566 hectares.

Since the drafting of the existing OCP, substantial changes both within and outside of the Plan Area (including increased residential growth and alterations to provincial legislation) would indicate that there is merit in proceeding with a review of the Official Community Plan.

The Electoral Area 'A' Official Community Plan (OCP) review began on May 10, 2008 with a Community Forum. The purpose of the Community Forum was to obtain input on what the community would like to see included in the Official Community Plan review, how the community would like to be involved in the process, and how the RDN should communicate with the community on issues related to the Official Community Plan review. The Community Forum also provided an opportunity for community members to present their views on sustainability. The input from the Community Forum formed the basis for the Terms of Reference.

Electoral Area 'A' has experienced a modest rate of growth since the late 1980's compared to other electoral areas and municipalities within the Regional District of Nanaimo. The population of Electoral Area 'A' grew from 4,661 persons in 1981 to 6,751 persons in 2006. This was an overall growth rate of approximately 45 percent during that time period with an average yearly increase of approximately 8 percent (during that same time the Regional District of Nanaimo's average yearly population increase was approximately 13%).

Although the rate of growth of Electoral Area 'A' is for the most part slower than other areas in the Regional District of Nanaimo, the increase in population is considered significant compared to other areas of the province. If this growth trend continues, as many as 8,700 people could be residing in Area 'A' by 2026.²

With respect to new construction, there has been a significant amount of development over the past few years as 553 building permits were issued between 2001 and 2006. The vast majority of those building

¹ RDN Electoral Area Statistics, Statistics Canada.

² Population estimate is derived from the existing 1981-2006 Census Data using the 'Forecast' function in Microsoft Excel.

permits were for single-family dwellings and accessory buildings and a limited amount of commercial/Industrial/Public buildings. There were no permits issued for duplexes or multi-family.

In general terms, the existing OCP is consistent with the goals and policies in the Regional Growth Strategy. The principle objective of this review is to rewrite the existing OCP to better meet the RGS goals. In addition, based on input from the Community Forum, the review is proposed to be conducted with a strong commitment towards sustainability, which will be refined in the OCP review process. It is also proposed that the OCP review process be guided by a set of sustainability principles that will be defined at the onset of the review process and will form the basis for the remainder of the review.

To guide the process for the preparation of a new OCP for Electoral Area 'A', staff has prepared a Terms of Reference for the project (see Schedule No. 1).

ALTERNATIVES

- 1. To receive the staff report and approve the Terms of Reference for the Electoral Area 'A' Official Community Plan Review and initiate the Area 'A' OCP Review.
- 2. To amend the Terms of Reference; then direct staff to proceed with the Area 'A' OCP Review.
- 3. To not proceed with the Electoral Area 'A' Official Community Plan Review at this time.

OFFICIAL COMMUNITY PLAN IMPLICATIONS

An OCP is the guiding land use document for a community, drafted on behalf of the community as a whole, based on significant public consultation. The OCP will be developed to reflect the needs and vision of the communities that make up Electoral Area 'A' and meet all the Provincial Legislative requirements. As noted in the Terms of Reference, the *Local Government Act* requires that an OCP include policy statements and land use map designations that address a number of issues including:

- location, amount, type, and density of residential development required to meet anticipated housing needs over a period of at least five years;
- targets for greenhouse gas emissions and policies and actions to achieve those targets;
- location, amount, and type of present and proposed commercial, industrial, institutional, agricultural, recreational, and public utility land uses;
- location and area of sand and gravel deposits that are suitable for future sand and gravel extraction;
- restrictions on the use of land that is subject to hazardous conditions or that is environmentally sensitive to development;
- phasing of any major road, sewer, and water systems;
- location of present and proposed public facilities, including schools, parks, and waste treatment and disposal sites; and.
- policies with respect to affordable housing, rental housing, and special needs housing.

In addition to the required content outlined above, an OCP may include the following:

- policies relating to social needs, social well-being, and social development;
- policies respecting the maintenance and enhancement of farming on land in a farming area or in an
 area designated for agricultural use in the community plan; and,
- policies relating to the preservation, protection, restoration, and enhancement of the natural environment, its ecosystems, and biological diversity.

From a legislative and policy perspective, the Area 'A' OCP will need to consider the Regional Growth Strategy and other RDN plans as well as any changes to Federal and Provincial Legislation including Bill 27. The OCP review will consider updated information on environmental features and will examine existing policies for urban containment areas and village nodes relating to infill and redevelopment and

provide further consideration of governance for the area. The public, through the consultation process on the OCP, will likely also identify other issues to be addressed.

It is expected that the Electoral Area 'A' Official Community Plan review process will conclude in early 2010. Staff are concerned that during the course of the review, applications to amend the OCP may be received. Amendment applications received during the review have potential to undermine the review process by proposing developments contrary to the direction of the new OCP. Therefore, staff recommends that the Board adopt a policy to not accept applications to amend the OCP while the OCP is under review.

SUSTAINABILITY IMPLICATIONS

In addition to the above, the OCP review process is proposed to be guided by a set of sustainability principles developed in consultation with the community early in the process. Once the principles are established, all decisions with respect to goals, objectives, and policies in the draft Official Community Plan must be consistent with one or more of the sustainability principles.

PUBLIC CONSULTATION IMPLICATIONS

The Electoral Area 'A' OCP Review Terms of Reference has been drafted in accordance with both the RDN Board Public Consultation Policy and the *Local Government Act* requirements. In addition, the proposed public consultation strategy has been developed in recognition of the input received at the Community Forum, where participants clearly identified the desire to incorporate a high level of community involvement through various methods throughout the process.

Following the process outlined in the Terms of Reference, the Electoral Area 'A' OCP Review will be conducted with wide ranging opportunities for public input which far exceed the minimum requirements of the *Local Government Act* including the formation of a Citizens Committee. In addition, as required by the *Local Government Act*, the OCP review process will also provide opportunities to solicit and incorporate input from other stakeholders, local governments, and government and non-government agencies.

In addition to the above, the following agencies have been identified as potential technical advisors to the Citizens Committee and the OCP process in general.

- a. Ministry of Environment
- b. Fisheries and Oceans Canada
- c. Vancouver Island Health Authority
- d. Ministry of Community Development
- e. Ministry of Transportation and Infrastructure
- f. City of Nanaimo
- g. Agricultural Land Commission
- h. Ministry of Agriculture
- i. Archaeological Branch of the Ministry of Tourism Sport and Art
- i. Regional District of Nanaimo Staff

FINANCIAL IMPLICATIONS

All costs related to the preparation of the Electoral Area 'A' OCP have been accounted for in the RDN 2008 Budget and will be included in the 2009 and 2010 budgets. As there are no Community Planning Grant monies available from the Ministry of Community Services, no funds beyond those budgeted for in the Terms of Reference have been allocated for the preparation of the OCP. Currently, one full-time staff equivalency has been slated for this project with additional temporary staff support as needed. It is

estimated that external costs, primarily related to public consultation, will be in the order of \$10,000 to \$15,000.

LEGAL IMPLICATIONS

The process to draft and adopt a new OCP must be consistent with the requirements outlined in the *Local Government Act*. By adopting the attached Terms of Reference, the Board of the Regional District is acknowledging that the Board has considered public consultation issues related to a proposed new Official Community Plan for Electoral Area 'A' and adopted a Terms of Reference that satisfies the requirements contained in section 879 of the *Local Government Act*.

VOTING

Electoral Area Directors - one vote, except Electoral Area 'B'.

SUMMARY/CONCLUSIONS

The Electoral Area 'A' Official Community Plan review is scheduled to be officially initiated this year with the public consultation process to begin in the fall of 2008. The planning process will be guided by a set of sustainability principles defined at the onset of the review process. In addition to a strong commitment towards sustainability, the OCP will also be prepared in consideration of the Regional Growth Strategy and other RDN plans and policies as well as Federal and Provincial Legislation. As outlined in the attached Terms of Reference, the planning process is designed to provide a diverse range of opportunities for various forms of meaningful public consultation, including participation by both a Citizens Committee and the community at large.

RECOMMENDATIONS

- 1. That the staff report on the Electoral Area 'A' Official Community Plan Review Terms of Reference be received.
- 2. That the Electoral Area 'A' Official Community Plan Review Terms of Reference (Schedule No. 1) be endorsed by the Board.
- 3. That the Board adopt a resolution that no applications to amend the Electoral Area 'A' Official Community Plan be accepted while the Official Community Plan is under review.

Report Writer

Manager Concurrence,


CAO Concurrence

General Manager Sucurience

COMMENTS:

Schedule No. 1

ELECTORAL AREA 'A' Official Community Plan Review



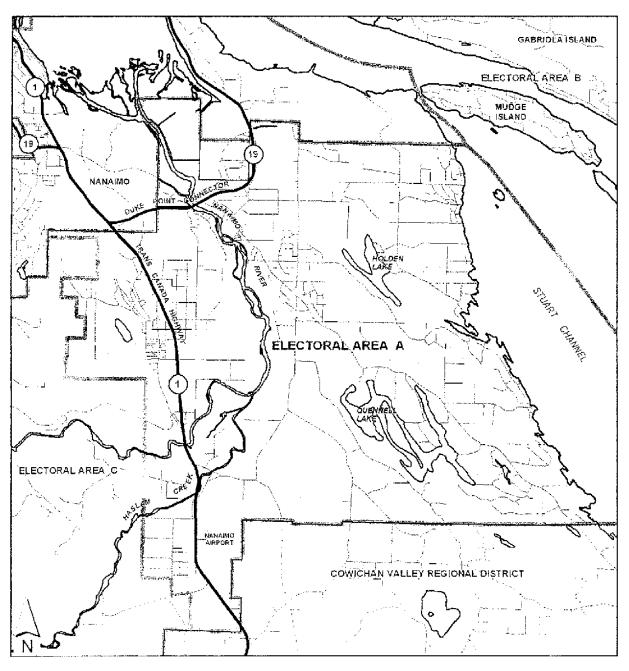
TERMS OF REFERENCE



REGIONAL DISTRICT OF NANAIMO JULY 2008

BACKGROUND

Electoral Area 'A' currently has one Official Community Plan (OCP), "Regional District of Nanaimo Electoral Area 'A' Official Community Plan Bylaw No. 1240, 2001". Since its adoption in 2001, it has not been subject to a detailed review other than to address changes in Provincial Legislation (The *Riparian Areas Regulation*). In addition, continuing development pressures and growing awareness about sustainability has created a need to review the Official Community Plan to ensure that it meets the needs of the community.



The Electoral Area 'A' Official Community Plan (OCP) Review began on May 10, 2008 with a Community Forum. The purpose of the Community Forum was to obtain input on what the community would like to see included in the Official Community Plan review, how the community would like to be

involved in the process, and how the Regional District of Nanaimo should communicate with the community on issues related to the Official Community Plan review. The Community Forum also provided an opportunity for community members to present their views on sustainability. A summary of the input received at the Community Forum is posted on the RDN website and is available upon request.

This document provides the Terms of Reference for the OCP Review and details the project's public consultation strategy and proposed background research strategy. The Terms of Reference provides the work program and serves as a 'checklist' to ensure the project successfully achieves its goals. In addition, this document outlines an approach for involving Electoral Area 'A' citizens in the review and drafting of a new official community plan (including information on the estimated sequencing of events as well as the roles and responsibilities of participants).

However, as the project progresses, the review process or time frames will likely require amendments to recognize new issues or allow for more in-depth discussion on certain issues. This flexibility is important to ensure that the planning process remains responsive to evolving circumstances, thereby meeting the needs of all participants.

SCOPE

Based on feedback from the Community Forum held May 10, 2008, the Electoral Area 'A' Official Community Plan review involves a complete rewrite and rethinking of the Electoral Area 'A' Official Community Plan to ensure that the new Plan is based on sustainability principles.

CONTENT

Pursuant to the Local Government Act, an OCP is a statement of objectives and policies to guide decisions on planning and land use management. That is, the intent of an OCP is to set out the community vision and 'course of action' for the Plan Area through a document that outlines the areas goals and the policies needed to achieve those goals. In addition, as the Regional District of Nanaimo has an adopted Regional Growth Strategy, the Local Government Act requires that the OCP be consistent with the Strategy.

The Local Government Act requires that an OCP include policy statements and land use map designations that address a number of issues including:

- location, amount, type and density of residential development required to meet anticipated housing needs over a period of at least five years;
- location, amount and type of present and proposed commercial, industrial, institutional, agricultural, recreational and public utility land uses;
- location and area of sand and gravel deposits that are suitable for future sand and gravel extraction;
- restrictions on the use of land that is subject to hazardous conditions or that is environmentally sensitive to development;
- phasing of any major road, sewer and water systems;
- location of present and proposed public facilities, including schools, parks and waste treatment and disposal sites; and,
- policies with respect to affordable housing, rental housing and special needs housing.

In addition to the required content outlined above, an OCP may include the following:

- policies relating to social needs, social well-being, and social development;
- policies respecting the maintenance and enhancement of farming on land in a farming area or in an area designated for agricultural use in the OCP; and,
- policies relating to the preservation, protection, restoration, and enhancement of the natural environment, its ecosystems, and biological diversity.

From a legislative and Regional District policy perspective, the new Electoral Area 'A' OCP will also need to consider the following:

- policies contained in the Regional Growth Strategy and other plans and policies for the Regional District of Nanaimo;
- updated information to improve the Inventory of Environmental Features;
- updated information from the Regional Parks and Trails Plan (March 2005);
- changes to Federal and Provincial Legislation; and,
- targets for the reduction of greenhouse gas emissions, and policies and actions with respect to achieving those targets.

The Local Government Act also sets out specific procedural requirements that must be met in the process of adopting an OCP. Specifically, the Local Government Act establishes referral and notification requirements, sets out standards for advertising and the holding of a public hearing, and specifies the types and applicability of Development Permit areas. The work plan proposed in this Terms of Reference fully achieves and, with reference to the proposed public consultation strategies, far exceeds the requirements of the Local Government Act.

In addition to the above, the Regional District of Nanaimo is a signatory to the British Columbia Climate Action Charter. Therefore, the Regional District of Nanaimo has agreed to develop strategies and take actions to achieve the following goals:

- i. being carbon neutral in respect of their operations by 2012, recognizing that solid waste facilities regulated under *the Environmental Management Act* are not included in operations for the purposes of this Charter;
- ii. measuring and reporting on their community's GHG emissions profile; and,
- iii. creating complete, compact, more energy efficient rural and urban communities

 (e.g. foster a built environment that supports a reduction in car dependency and energy use, establish policies and processes that support fast tracking of green development projects, adopt zoning practices that encourage land use patterns that increase density and reduce sprawl).

Therefore, the OCP review must also consider the Regional District of Nanaimo's commitment to the British Columbia Climate Action Charter.

PUBLIC CONSULTATION STRATEGY

The Regional District of Nanaimo's Public Consultation policy is based on the premise that those who are affected by a decision or plan have a right to be involved in the decision-making process. While the *Local Government Act* sets out minimum requirements (as outlined below), it is the intent of this Terms of Reference to propose a Public Consultation Strategy that goes well beyond the requirements of the *Local Government Act*. The success of the public process component of the Electoral Area 'A' Official Community Plan Review will be achieved through the implementation of the following guiding principles:

- Anyone likely to be affected by a decision shall have opportunities for input into that decision;
- The consultation process shall allow for a meaningful level of involvement;
- All positions and input received will be considered; not all input can and will be accommodated;
- The process shall recognize and take into account the different characteristics and abilities of the community;
- The process shall recognize interdepartmental issues and concerns, and shall involve and coordinate internal staff resources as necessary or appropriate;
- The integrity of broad public involvement must be paramount to the process and must not be superseded by any individual or interest group;
- The RDN shall provide feedback, in a timely manner, about how public input has been utilized in Board decisions, and how the public will be affected;
- An evaluation component shall be built in to the process to allow those involved to learn from past experiences and to ensure the proper use of resources; and,
- The intent of the public participation component is to far exceed all required consultation requirements in the *Local Government Act*.

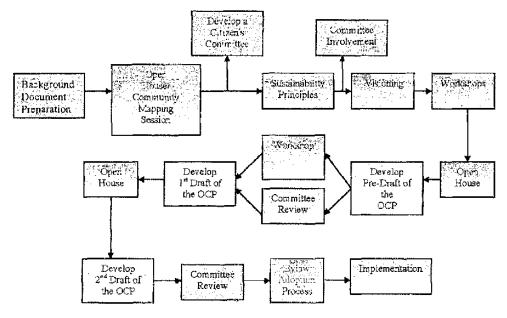
Pursuant to the Local Government Act, the Board of the Regional District must specifically consider whether consultation is required with the Board of any regional district that is adjacent to the area covered by the plan, the council of any municipality that is adjacent to the area covered by the plan, First Nations, school district boards, greater boards and improvement district boards, and the Provincial and Federal governments and their agencies. The Board of the Regional District makes this determination with their approval of the Terms of Reference for the preparation of the Official Community Plan.

In addition, as outlined in section 879 of the *Local Government Act*, during the development of an OCP, or the repeal or amendment of an Official Community Plan, the Regional District must, at a minimum, provide one or more opportunities it considers appropriate for consultation with persons, organizations, and authorities it considers will be affected.

OCP REVIEW PROCESS

The following diagram is a simplified version of the proposed OCP review process. It should be noted that on the fly amendments may be required to accommodate specific issues and community needs.

The proposed schedule and detailed description of each step in the process is shown below.



BACKGROUND RESEARCH

As part of the Electoral Area 'A" OCP review process, a number of background reports are proposed to be completed to inform the new OCP. The following summarizes the proposed reports:

Community Wildfire Vulnerability Assessment

In conjunction with the Regional District of Nanaimo's Emergency Coordinator, a community wildfire vulnerability assessment will be completed. This information will be reviewed to consider options for managing the risk associated with wildfire in the new OCP.

Groundwater Assessment

In cooperation with the Ministry of Environment, a Terms of Reference will be developed for the hiring of a consultant to do a detailed groundwater assessment which would provide a clearer picture of the hydrogeology of the Plan Area. The resulting information will be used to inform the community and to develop a strategy for groundwater/aquifer protection in the new OCP.

Servicing Strategy

In consultation with the Environmental Services Department, a Terms of Reference will be developed for the hiring of a consultant to conduct a feasibility study that identifies and evaluates options for providing sewer servicing to properties within the existing Urban Containment Boundaries and water servicing for Cassidy. The results of the report would assist the community and RDN by providing some guidance on potential servicing strategies and policies for the new OCP.

Active Transportation Plan

A consultant will be hired to conduct an Active Transportation Plan for the Plan Area. The purpose of the study is to inventory existing active transportation infrastructure, identify opportunities for active transportation, and recommend actions, policies, and an implementation strategy for inclusion in to the new Area 'A' OCP.

Technical Background Report – A snapshot of the Plan Area Today

Staff is proposing to conduct an in-depth analysis of the current OCP policies and zoning regulations to create a Plan Area build out and provide the community with baseline information to assist with developing a new OCP. The technical background report will also provide background information on population, housing, land use, environmentally sensitive areas, fish habitat, etc. that can be used in consideration of the new OCP.

REQUEST FOR INPUT AND REFERRALS

While referrals are required to specified groups pursuant to The Local Government Act, it should be noted that the groups and agencies listed below exceeds the requirements of the Local Government Act. In addition, the ongoing involvement of these groups and agencies from the plan initiation to plan completion is well beyond the normal requirements and is intended to result in a co-operative plan process and a more comprehensive and accurate OCP.

The following agencies and organizations will receive formal referrals from the Regional District of Nanaimo with respect to the Electoral Area 'A' OCP review.

Local Government Provincial Agencies City of Nanaimo Ministry of Community Development Cowichan Valley Regional District Ministry of Transportation and Infrastructure Ministry of Environment British Columbia Parks Ministry of Forests and Range Ministry of Agriculture and Lands Ministry of Energy, Mines, and Petroleum Resources Integrated Land Management Bureau Agricultural Land Commission Federal Agencies First Nations Fisheries and Oceans Canada Snuneymuxw First Nation Chemainus First Nation Canadian Wildlife Service Transport Canada Other Government Agencies School District No. 68 Vancouver Island Health Authority North Cedar Improvement District Cranberry Fire Protection District Nanaimo Regional Airport British Columbia Hydro Terasen Gas

In addition to the above-noted agencies, other groups and service providers will be consulted as part of the broader consultation process.

Technical Advisors from the following agencies will be identified:

- a. Ministry of Environment
- b. Vancouver Island Health Authority
- c. Ministry of Transportation and Infrastructure
- d. City of Nanaimo
- e. Agricultural Land Commission
- f. Ministry of Agriculture
- g. Archaeological Branch of the Ministry of Tourism Sport and Art
- h. Regional District of Nanaimo Staff

SCHEDULE and Description of the Proposed Process

The following outlines the schedule of events and publications and sets out the key elements of each step in the Electoral Area 'A' OCP process.

Estimated Start Date	Process Description
June/July 2008	Terms of Reference: Draft Terms of Reference for the OCP review.
July/August 2008	Technical Background Report: Staff will conduct an in-depth review of the existing OCP policies and zoning and produce background information, build out tables, and a report.
July/August 2008	Terms of Reference: Terms of Reference for the following projects will be drafted and put out for Request for Proposal: Groundwater Assessment; Sewer Servicing Strategy; Water servicing strategy for Cassidy and, Active Transportation Plan
August/September 2008	Develop Citizens Committee: Following the previous stages of the OCP review process and the guidelines in the Citizens Committee Terms of Reference, staff will proceed with establishing the Committee and initiating dialogue on the OCP Review process. It should be noted that amendments to the proposed OCP review process may be required to accommodate recommendations from the Committee.
	A report will be sent to the EAPC providing details about the Citizens Committee membership candidates with recommendations for appointment. As per the Citizens Committee Terms of Reference, Committee members shall be recommended by the EAPC.
August 2008	Preliminary Referrals: Referrals introducing the OCP review will be sent to the above-listed agencies and organizations.
August 2008	Newsletter 1: The first newsletter will be sent out containing an overview of the OCP review process and an invitation to participate.
September 2008	Open House/Community Meeting: Three Open Houses will be held (Cedar, South Wellington, and Cassidy) to present the Terms of Reference and Technical Background report. The OCP review process as well as a review of sustainability principles will also be presented.
October 2008	Community Mapping Sessions: Three Community Mapping Sessions will be held (Cedar, South Wellington, and Cassidy). Illustrative maps will be prepared showing various elements of the community. Participants will be asked to identify important community features and explain their relevance and linkages to the community. The maps will be updated to produce a comprehensive inventory of the significant features in the community which will provide baseline information for use later in the OCP review process.
	An update report will be prepared and presented to the Board.
November 2008	Sustainability Principles: A set of preliminary principles will be developed based on community input at the May 10 Community Forum. A facilitated

Estimated Start Date	Process Description
The state of the s	session will be held to refine the principles and create a more descriptive set of principles to guide the OCP process.
	The principles will be reviewed with the goal of consolidating them into fewer than 10.
	Community Feedback will be solicited using a number of techniques which may include surveys, interviews, online forums, press releases, and attendance at public events to test and gain support for the principles.
December 2008	Visioning: Based on the principles developed during the sustainability principles workshop, a full day workshop will be held where the community would be asked "What would you like your community to look like in 25 years?"
	A report will then be produced evaluating the input and its contribution towards the previously identified principles.
January 2009	Workshop: A workshop(s) will be held where participants will be led through an exercise to identify goals, objectives, and policies that work towards achieving the previously identified vision.
	Examples of some of the topics to be considered include: Environmental Protection, Transportation, Servicing, Urban Containment, Food Security, Greenhouse Gas Reduction, Protecting Rural Integrity and Functioning Rural Landscapes.
	A report will be drafted describing and analysing the desired goals, objectives, and policies. The report will also explain the implications of each desired objective and goal and generally what will be required with respect to implementation.
	Staff will circulate the report to the Citizens Committee for comments and then use a number of techniques to test and gain support for the proposed objectives, goals, and policies which may include surveys, web forums, a press release, and attendance at public events. The report, along with a summary of the comments received, will be forwarded to the Board for information.
January 2009	Newsletter 2: A newsletter will be produced providing an update on the OCP review process and the next steps in the process.
March 2009	Develop pre-draft of the OCP: The OCP will be drafted and released to the Citizens Committee one section at a time. Once the Committee has reviewed a section and staff have made any necessary amendments, that section will be released to the general public for review.
March/April 2009	Newsletter 3: A newsletter containing an update of the OCP review process and next steps will be sent out.
April 2009	Open House: Once the draft is complete in its entirety, an Open House will be held to present the draft OCP.
	The RDN will consider a design charrette for those interested in talking about desirable design characteristics within the Village Centres.
	RDN staff will also attend community events and meetings, and set up information booths about the OCP process.

Estimated Start Date	Process Description	
	An update report will be provided to the Board summarizing the results of the Workshop.	
May-August 2009	Develop 1st Draft of the OCP: After considering the comments and suggestions from the Citizens Committee and the Open House, amendments will be made to the pre-draft to produce the first draft of the OCP.	
September 2009	Open House: Once the 1 st draft is reviewed by the Citizens Committee, three Open Houses will be held (Cedar, South Wellington, and Cassidy) to present and obtain input on the draft.	
October 2009	Develop 2nd Draft of the OCP: In response to comments received at the Open House, a second draft will be produced and referred to the Citizens Committee for comments.	
October 2009	Newsletter 4: The final newsletter containing an update on the OCP review process and next steps will be sent out.	
November 2009	Initiate Bylaw Adoption Process: A report and corresponding OCP bylaw will be prepared and forwarded to the Board for consideration of 1 st and 2 nd Reading.	
November 2009	Formal Referrals: Formal referrals will be sent to the above listed agencies and organizations.	
December 2009	Public Hearing: A Public Hearing will be held in accordance with Section 890 of the Local Government Act.	
January 2010	Consideration of 3rd Reading: The OCP bylaw and a staff report will be forwarded to the Board for consideration of 3rd reading.	
March 2010	Ministry of Community Development Referral: The OCP Bylaw will be forwarded to the Ministry of Community Services for the Minister's approval.	
April 2010	OCP Adoption: The OCP bylaw and a staff report will be forwarded to the Board for consideration of adoption.	
May 2010	OCP Implementation: A report and a bylaw containing the implementation actions identified in the OCP will be prepared and presented to the Board for consideration of 1 st and 2 nd reading.	
Ongoing	OCP Implementation Process: The OCP implementation process may continue and is envisioned to include an extensive public participation component.	

As outlined above, the process is designed to engage the general public while at the same time allowing interested residents and stakeholders the ability to participate at many different levels through various methods of public participation.

TIMEFRAME

It is proposed that a draft OCP will be finalized by the fall of 2009 and adopted by early 2010.

ROLES AND RESPONSIBILITIES

The Role of the Citizens Committee is defined in the Terms of Reference attached as Attachment No. 1. In general the Citizen Committee's role is to share information about the OCP review with the community, to identify issues and questions from the community and bring them to the RDN, to respond to ideas and proposals from the RDN prior to presenting them to the community, and make non-binding recommendations to the RDN on various components of the draft OCP throughout the review process.

The Role of the General Public is to provide general guidance and input on how the community sees itself growing and changing over time and what it is willing to do to get there. Ultimately, the general public's role is to participate in the OCP process and provide various forms of feedback throughout the process.

The Role of the Electoral Area Director is to provide situational leadership throughout the community planning process by chairing, facilitating, and/or presenting at public events, and reporting to the RDN Electoral Area Planning Committee and Board on the process as required.

The Role of the Electoral Area Planning Committee is to review the Plan from a regional and sub-regional perspective and make recommendations to the RDN Board on the Plan as it proceeds through the bylaw adoption process.

The Role of RDN Planning Staff is to organize and provide technical support for the project. This includes gathering and collating data, consulting with the public, producing and designing documents/consultation materials, and drafting the Official Community Plan.

In accordance with the *Local Government Act* and the "Regional District of Nanaimo Regional Growth Strategy Bylaw No. 1309, 2002" the **Intergovernmental Advisory Committee** must review the Regional Context Statement that is to be included in the Plan.

RESOURCES AND BUDGET

All of the work to gather and collate data, consult with the public, produce and design documents/consultation materials, and draft the Official Community Plan will be completed by RDN staff as outlined in the 2008, 2009 and 2010 RDN annual budgets.

The cost of hiring consultants to conduct the proposed Groundwater Assessment and Sewer Servicing Strategy is allocated in the 2008 RDN budget. The proposed Active Transportation Plan is funded through grant funding from UBCM,

One full-time staff equivalent and mapping resources will be assigned to the project through to completion. The Community Planning Budget for 2008 includes funds to cover costs associated with the public consultation process, including mapping services, public processes, mailings, advertising, and rentals.

FINAL PRODUCT AND MONITORING

The final product will be an adopted OCP that applies to all of Electoral Area 'A'. The OCP will reflect the vision and goals of the people who live in the area and the policies and/or regulations of the region and senior levels of government.

Area A Official Community Plan - Terms of Reference July 9, 2008 Page 16

The process will be evaluated pursuant to the successful completion of the consultation requirements specified in the *Local Government Act*, public consultation policies adopted by the RDN, and the process outlined in this Terms of Reference.

Attachment No. 1



Electoral Area 'A' Official Community Plan Review Official Community Plan Citizens Committee

Background

The Regional District of Nanaimo has initiated a review of the Electoral Area 'A' Official Community Plan (OCP), which was adopted in 2001. The purpose of the review is to produce a new OCP to guide decisions on planning and land use management. The Plan review will be conducted in accordance with the Local Government Act which specifies the purpose, required content, and adoption procedures of OCPs.

One of the desired outcomes of this Plan review is the adoption of an Official Community Plan that is accepted by the community and will have a positive social, economic, and environmental impact on how the Plan Area grows and changes over time.

Role of Committee

The role of the Electoral Area 'A' Official Community Plan (OCP) review Citizens Committee is to represent the community's interest in creating and guiding the Electoral Area 'A' OCPs goals, objectives, policies and implementation strategies. Specifically, the Citizens Committee will review and provide recommendations on various topics related to the Official Community Plan, in collaboration with Regional District of Nanaimo staff that will facilitate, not replace, broad public participation in the process.

Purpose

The purpose of the Citizens Committee is to participate directly and actively in the OCP review process. In addition, the Citizens Committee will:

- 1. identify key issues relating to the community, future development, and growth management;
- 2. share information about the OCP review with the community;
- 3. review and provide comments on the Technical Background Report to ensure that the information in the report is correct and complete and to identify additional issues and information that should be considered in the Plan review;
- 4. identify issues and questions from the community and bring them to the Regional District of Nanaimo;
- 5. respond to ideas and proposals from the RDN prior to presenting them to the community;

- 6. make non-binding recommendations to the RDN on various components of the draft OCP throughout the review process;
- 7. assist in the public consultation program, advertising, and scheduled events;
- 8. review and provide comments and recommendations on each version of the draft Official Community Plan;
- 9. review and provide comments on any other issues of relevance to the Plan referred from the Regional District of Nanaimo;
- assist Regional District of Nanaimo planning staff in identifying and evaluating potential alternatives to key issues relating to the community, future development, and growth management; and,
- 11. provide information about the OCP review process to the community and encourage community involvement.

Membership

- 1. The OCP Citizens Committee will be comprised of a maximum of 12 members of the community.
- 2. Committee member selection will strive to maintain a balance between social/cultural, economic, and environmental interests and expertise, and between citizens at large.
- Committee members shall reside, be employed, and/or own or have interest in property within the Plan Area.
- 4. The Electoral Area Director or his Alternate shall serve on the OCP Citizens Committee as a non-voting Ex Officio member and shall not be included towards the maximum number of Committee Members.

Recruitment

The Electoral Area Director, with the assistance of Regional District of Nanaimo staff, will recruit 12 members to serve on the OCP Citizens Committee by:

- 1. Advertisement in the Take 5 and the Nanaimo Daily News and/or Nanaimo News Bulletin newspapers;
- 2. Inviting the following stakeholders to select an appropriate representative to participate on the Committee:

Committee Members

- a. Community Associations
- b. Business Community
- c. Snuneymuxw First Nation
- d. School District 68
- e. North Cedar Improvement District
- f. Airport Representative
- g. Chemainus First Nation
- h. Farming Community
- i. Development/Construction Industry

In addition to the above, the RDN will divide the Plan Area into a number of geographic units and will endeavour to obtain representation from each geographic unit.

In the event that the above methods are unsuccessful in recruiting a balance between geographic, social/cultural, economic, and environmental interests and expertise, and between citizens at large, the Electoral Area Director will then use other methods of recruitment such as word of mouth and letters to other various groups, organizations, and individuals.

Meetings

Conduct

- 1. All Committee meetings will be conducted in an orderly and business-like manner and will be advertised and open to the public.
- The order of business will be indicated in the agenda which will be prepared by the Chairperson
 and the staff liaison. Any additions or changes in the prepared agenda may be requested by a
 Committee member and must be approved by a majority vote of the Committee members at the
 meeting.
- 3. All Committee meetings shall commence at the stated time. The conduct of meetings shall enable members of the Committee to consider information presented, weigh evidence related thereto, and make informed decisions.
- 4. Committee members will respect the following rules of meeting conduct:
 - Group discussion is important; and everyone should get a chance to speak;
 - Provide honest, open opinions;
 - Agree to disagree; consensus may not always to achieved; and
 - Promise to stay on track and on topic.

Meeting Frequency

Dates, times and places of the meetings will be established at the first Committee meeting. Once established, notice of these meetings will be posted in a visible location in the Regional District of Nanaimo Administration Building and a schedule will be given to each member of the Committee.

Procedure

- 1. The OCP Citizens Committee will elect a chairperson during as its first order of business during its inaugural meeting.
- 2. The OCP Citizens Committee will operate on a consensus basis, with extensive community consultation. Consensus means there is substantial agreement where all group members can accept a decision.
- 3. If consensus cannot be achieved, all positions will be forwarded to the Electoral Area Director.
- 4. Attendance by at least half of the OCP Citizens Committee members will be considered a quorum.
- 5. The OCP Citizens Committee is appointed by the Regional District Board, and reports to the Electoral Area Director who reserves the right to recommend to the Electoral Area Planning Committee amendments to the OCP Citizens Committee structure as required, the appointment of new members to the OCP Citizens Committee, or the termination of the OCP Citizens Committee. The reasons for any decision in these matters will be publicly stated.
- 6. The Official Community Plan Citizens Committee may request technical expertise and advice from the various ministries and agencies who are involved as technical advisors to the Committee.

- 7. The OCP Citizens Committee shall endeavour to forward meeting minutes to the technical advisors.
- 8. The OCP Citizens Committee may hear delegations on issues being considered or on proposed content in the Plan.
- Members of the OCP Citizens Committee must declare their property interests at the on-set of the Plan process, and must excuse themselves from recommendations related to their particular property interests.
- 10. Regional District Planning staff or consultants contracted to undertake the parts of the project will be available, as required, to explain the legislative and technical context which affects the review, and the implications of proposals or recommendations made by the OCP Citizens Committee.
- 11. Staff or consultants will also be responsible for drafting amendments to the current Official Community Plan or for drafting a new Plan.
- 12. The amended or new Plan will be presented to the public to allow comment on the Official Community Plan as part of a public consultation program using methods to be determined by staff with input from the OCP Citizens Committee and approved by the Regional District Board.
- 13. As an Ex Officio member of the OCP Citizens Committee, the Electoral Area Director or Alternate Director will provide background information, advice and direction. The Electoral Area Director or Alternate Director cannot vote or present motions to the OCP Review Committee.
- 14. A secretary will be provided by the RDN to prepare agendas in consultation with the Electoral Area Director, record minutes, and distribute those minutes to each member after the meetings.
- 15. The OCP Citizens Committee has no authority to call public meetings, commit funds, enter into contracts, or represent the RDN.
- 16. The recommendations of the Official Community Plan Citizens Committee shall be considered by the Electoral Area Director, but shall not be binding.
- 17. The OCP Citizens Committee may consider establishing neighbourhood planning teams to address neighbourhood-specific issues that arise throughout the process. These teams must be comprised of residents' local the particular neighbourhood in question, who may or may not include members of the OCP Citizens Committee. The Official Community Plan Citizens Committee shall give weight to the opinions and recommendations from a neighbourhood planning team. A neighbourhood planning team shall be bound by the same terms and conditions as the OCP Citizens Committee set out in this document.

Minutes

The Regional District of Nanaimo will prepare the minutes of all committee meetings. The minutes shall be signed by the committee chair and made available to the public, committee members, and the Board.

Delivery of Meeting Minutes

Prior to a committee meeting a copy of the agenda will be mailed, delivered by email, or available for pick up from the Regional District of Nanaimo Planning Department. Copies of communications and other documents and exhibits, which are available and pertinent to the meeting, will also be available.

Committee members shall become familiar with the agenda and supporting materials prior to the meeting, and shall obtain any additional information that may be necessary to make well-informed recommendations.

Committee Recommendations and Reports

Concerns or advice from the OCP Citizens Committee shall be in the form of written recommendations to the Electoral Area Director.

Attendance at Meetings

Attendance at meetings will be encouraged for all committee members. In situations where a particular member cannot attend, the Regional District of Nanaimo will forward a copy of the minutes of the meeting to that committee member. Each committee member is responsible for informing staff if they will be absent at the next meeting. Frequent non-attendance by a committee member will be reviewed by the Electoral Area Director and may warrant a replacement being sought.

Meeting Facilitator

The Chair shall preside at all meetings of the committee, maintain order, and ensure the rules of the committee are followed. An alternate chair will be selected by the members of the committee in the event of an absence.

Remuneration

- 1. Members of the OCP Citizens Committee will serve without remuneration but the RDN will pay appropriate preapproved and necessary expenses that arise directly out of the performance of their duties as members of the Official Community Plan Citizens Committee in accordance with the Financial Administration Act and Regulations.
- 2. The RDN will cover necessary meeting expenses (room rental, meals, etc.) if applicable.
- 3. Secretarial Services will be provided by the RDN.
- 4. Meeting locations will be decided by the OCP Citizens Committee and coordinated by the Regional District of Nanaimo.



Electoral Area 'A' OCP Citizens Committee Membership Application

Name of Applicant:			Phone Number:
Address:			tions:
Province:			
Postal Code:			en verifi
Please tell us where you l	live, work, or own prope	etty in Electoral Area 'A'.	
Are you a member of a co If so please provide the Si		zation, association, or shorety	that is registered or just established by volunteer membership.
Please toll us why you are	: interested in participati	ing in the Official Community	Plan Citizens Committee (or attauh letter).
Do you heve a particular i If yes, please specify,	interest or expertise in an	ny of the following aspects of	the community: economic, social/cultural, or anvironmental?
We articipate that the OC sessions during this time?		ike almost 2 years to complete	Would you be available to attend meetings/workshop
if not selected for the OCF	- Citizons Commuttee, w	vould you like to be informed (of involvement opportunities as the process unfolds?
[Yes	. TNp	confirmation email and must	your email address to the 40N email aled system. You will receive a follow the included instructions to braize your acceptance. You will then the OCP process and can unsubscribe at any time.
Reference prior to submit interest in property with purposes will be limited to	thing your application. I in the Plan Area, Selection 12 people for effective	Please note Committee Moretton criteria seek to maintain o	RDN Planning Department Please review the Terms of nhere must reside, be employed, and/or, own or have a balance of interests within this group, which for practical er avenues are being developed as we are seeking as wide a you will be contacted.
Signiture			Date
		Regional District of Nam	airm D

Regional District of Nanaims 6308 Hammond Bay Road, Nanaimo, BC, V9T 6N2 Phone: (250) 396-6510 Fax: (256) 390-7511 Weh: www.rdn.b..ca



	RDN	REPORT
	CADA	PPROVAL
EAP	V	Special July 22/08
COW		
	11.44	t & 2000

MEMORANDUM

TO:

Paul Thompson

BOARD DATE:

July 11, 2008

Manager of Long Range Planning

FROM:

Ginny Cosgrove

Senior Planner

FILE: 6480 00 EAH VP

SUBJECT:

Electoral Area 'H' Village Planning Project - Terms of Reference

RHC

PURPOSE

To consider the Terms of Reference for the Electoral Area 'H' Village Planning Project and to initiate the project.

BACKGROUND

The Electoral Area 'H' Official Community Plan (OCP), adopted in 2004, designates and provides guidance on the development of three village centres in Electoral Area 'H'. They are named the Dunsmuir, Qualicum Bay and Bowser Village Centres (see Schedule No. 1 for Location Map). In addition to providing policy direction for the village centres, the OCP directs that village centre plans be carried out within five years or before the next OCP review.

At the request of the Area Director, and based on community interest and OCP direction, the Regional District of Nanaimo (RDN) has allocated funding in 2008 to start working with the community to look at village planning.

Project research began in mid-April 2008. Given the strong interest on the part of Area 'H' residents to participate in matters affecting land and resource use in their community, Planning staff held an Open House in June 2008 to provide the community with the earliest opportunity to share its views regarding the village centres and village planning generally. This outreach also helped Planning staff to become more familiar with the area, and to begin to better understand, from a community perspective, the range of planning issues related to the Area 'H' Village Centres and village planning. A questionnaire was developed, seeking input on a range of topics, including:

- guiding principles for the project;
- what is important to people as we undertake further planning;
- more specific issues and opportunities, related to all three village centres, a particular centre area, or surrounding area;
- the concept of preparing a village plan versus a village centre plan;
- who should be involved in this project; and,
- how the RDN should communicate about the project with the community.

The proposed Terms of Reference (see Schedule No. 1) is based on the results of initial research and community feedback. While efforts have been made to anticipate the scope of work required, flexibility will be required to adjust or fine-tune the work program in response to emerging issues or opportunities.

ALTERNATIVES

- 1. That the Terms of Reference for the Electoral Area 'H' Village Planning Project (Schedule No. 1) be approved.
- 2. That the Terms of Reference for the Electoral Area 'H' Village Planning Project (Schedule No. 1) be approved with amendments from the EAPC.
- 3. That the Terms of Reference for the Electoral Area 'H' Village Planning Project (Schedule No. 1) not be approved.

LEGISLATIVE/POLICY IMPLICATIONS

From a legislative and policy perspective, it is anticipated that the Area 'H' Village Planning Project will result in the creation of Village Plan(s) which will be incorporated into the existing Electoral Area 'H' Official Community Plan through an OCP amendment process. Amendments to the Regional Growth Strategy may also be required.

This project is not intended to serve as a fuller review of the Official Community Plan for Area 'H'. Rather, the project will rely to the extent possible on existing policies contained in the OCP, and make changes and additions to the OCP only where these changes are required to implement the Village Plan(s).

SUSTAINABILITY IMPLICATIONS

The proposed Terms of Reference addresses sustainability issues by establishing a set of principles at the beginning of the project which will guide the village planning process. It is anticipated that the results of the project will lead to a better understanding of how sustainability issues can be addressed in this part of the region through village centres and village planning, and that resulting plan(s) will lead to more sustainable outcome(s).

PUBLIC CONSULTATION IMPLICATIONS

The Area 'H' Village Planning Project Terms of Reference has been drafted in accordance with both the RDN Board Public Consultation Policy and the *Local Government Act* requirements. In addition, the proposed public consultation strategy has been developed in consideration of input received at the June 2008 Open House and through questionnaire feedback.

The proposed public consultation process outlined in the Terms of Reference will offer ongoing opportunities for meaningful community input which far exceed the minimum requirements of the *Local Government Act*, and will include the formation of a Community-based Project Committee which can help to ensure that a comprehensive approach to public consultation is undertaken.

FINANCIAL IMPLICATIONS

Currently, one full-time staff equivalency has been slated for this project for 2008 with additional temporary staff support as needed. All costs related to the project for 2008 have been accounted for in the 2008 Community Planning Budget and the 2008 RDN Community Works Fund Budget. Costs for 2009 will be included in the 2009 budget.

LEGAL IMPLICATIONS

The process of preparing the OCP amendment must be consistent with the requirements outlined in the Local Government Act. By adopting the attached Terms of Reference, the Board of the Regional District is acknowledging that the Board has considered public consultation issues related to an eventual amendment to the Electoral Area 'H' Official Community Plan and adopted a Terms of Reference that satisfies the requirements contained in Section 879 of the Local Government Act.

VOTING

Electoral Area Directors - one vote, except Electoral Area 'B'.

SUMMARY/CONCLUSIONS

The Area 'H' Village Planning Project is scheduled to begin this year with the public consultation process to begin in the fall of 2008. The planning process will be guided by a set of sustainability principles established at the beginning of the project. In addition to a strong commitment towards sustainability, the project will be carried out in consideration of the Regional Growth Strategy and other RDN plans, and policies as well as Federal and Provincial legislation. The project is designed to provide a diverse range of opportunities for various forms of meaningful public consultation, including participation by both a Project Committee and the community at large.

RECOMMENDATIONS

1. That the staff report on the Area 'H' Village Planning Project Terms of Reference (Schedule No. 1) be received.

2. That the Area H Village Planning Project Terms of Reference (Schedule No. 1) be approved.

General Manager Concurrence

CAO Concurrence

CAO Concurrence

COMMENTS:

Schedule No. I Area H Village Planning Project Terms of Reference

1.0 Background

The Electoral Area 'H' Official Community Plan (OCP), adopted in 2004, designates and provides guidance on the development of three village centres in Electoral Area 'H'. They are named the Dunsmuir, Qualicum Bay and Bowser Village Centres (see Appendix 1 for Location Map). In addition to providing policy direction for the village centres, the OCP directs that village centre plans be carried out within five years or before the next OCP review.

At the request of the Area Director, and based on community interest and OCP direction, the RDN has allocated funding in 2008 to start working with the community to look at village planning.

The general location of the three Area 'H' village centres was first identified in the 1997 Regional Growth Strategy. The boundaries of the centres were developed through the Shaw Hill – Deep Bay Official Community Plan process in 1996, at which time a number of planning policies were developed to assist with the implementation of the village centres, including residential densities, density bonuses, development permit requirements, and the use of a design panel process. Policies were also included requiring further assessment of the Dunsmuir Village Centre prior to further rezoning of this area. Prior to the next OCP review in 2003, few changes occurred in the village centre areas, due in part, to issues related to sewer servicing.

Through the 2003 - 2004 OCP Review process, a number of the original village centre policies were removed in favour of creating village centre plans. The current OCP implementation schedule identifies further studies and works required to address village centres, including investigations of sewer servicing requirements for village centres, a watershed study with specific reference to aquifer quality and quantity, and the creation of village centre plans. While providing some policy direction for the village centre areas, the OCP does not specifically outline what the village centre plans would need to address.

The last few years have seen continued residential and population growth in the Dunsmuir to Deep Bay areas, with only a limited amount of residential development occurring within the village centre areas. The Bowser Village Centre area continues to diversify in terms of the mixture of uses and services, including the recent introduction of a library. There is interest in developing seniors housing in the area.

There is likely to be continued interest to develop outside of the village centre areas, including the Deep Bay area, which was never included as a village centre, but has commercial activities taking place in association with the Deep Bay wharf, shellfish industry activities, and the shellfish research station.

There was a high degree of community participation in the 2003 - 2004 OCP review, and the Electoral Area 'H' Official Community Plan contains a Community Values Statement which states, amongst other values, the requirement for "comprehensive public consultation with respect to decisions about the future development of all lands and services within (Area 'H') communities".

Prior to developing the proposed Terms of Reference for this project, Planning staff held an Open House in Area 'H' on June 9, 2008 to help staff better understand the scope of planning issues related to the village centres and village planning from a community perspective. An in-depth questionnaire was developed, seeking input on a range of topics, including:

- what has been happening since the last OCP review;
- guiding principles for the project;
- what is important to people as we undertake further planning;
- more specific issues and opportunities, related to all three village centres, a particular centre area or surrounding area;
- questions or comments on the location, size or boundaries of the village centres;
- the concept of preparing a village plan versus a village centre plan;
- who should be involved in this project; and,
- how the RDN should communicate about the project with the community.

Feedback results are contained in a separate report which can be made available upon request. While the RDN did not receive a large number of responses (14 questionnaires returned in addition to open house comment boards available to the 40 - 50 open house attendees), the results did help staff to understand better the scope of planning issues related to the Area 'H' village centres.

The results suggest that:

- changes in the community are being noticed, in terms of additional residential and population growth;
- there is support to develop a set of sustainability principles that would guide village planning and the RDN Strategic Plan Vision Statement, the RGS Goals and the Electoral Area 'H' OCP Community Values Statement could be a good basis from which to derive these principles;
- there are questions regarding the location, size or boundaries of the existing village centres;
- there is support to prepare "village plan(s)", as opposed to "village centre
 plans", the difference being that village plan(s) would help to provide
 direction on the village centres and provide a better picture of how village
 centres relate to the surrounding context; and,

- the scope of issues that are on the minds of residents include:
 - mobility (road safety, alternatives to car travel, including public transit, rail, and walking and cycling connections);
 - the location and type of additional local commercial and tourist uses;
 - health services:
 - infrastructure (water, sewer, storm water);
 - affordable housing and types of housing:
 - the role of open space in village centres;
 - sustainability and environmental protection;
 - sense of place, community identity and how much and what type of growth is desired;
 - the future of the Dunsmuir, Qualicum Bay, Bowser and Deep Bay areas and the roles of each of these areas; and,
 - financial implications of village planning.
- Everyone in the community should have the opportunity participate in this project, and efforts should be made to encourage groups that are typically under-represented (e.g. youth);
- A range of communication methods should be considered including, open houses, newsletters, e-mail, and advertisements through The Beacon.

The feedback received through this process, along with initial background research have helped to shape the proposed Terms of Reference. While efforts have been made to anticipate the scope of work required, flexibility will be required to adjust or fine-tune the work program in response to emerging issues or opportunities.

2.0 Purpose

The purpose of the Area 'H' Village Planning Project is two-fold:

- 1. To carry out a planning process that is based on Sustainability Principles, and which assists the Area 'II' Community in determining how it would like to address these principles through village centres and village planning.
- 2. To prepare a village plan(s) which provides a more comprehensive planning strategy for the development of village centres, and which recognizes the relationship of the village centres to one another and to the surrounding areas.

Supporting goals include:

- To carry out a public participation process which provides opportunities for all interested residents, business owners, community interest groups, and government agencies to participate in village planning for Area 'H';
- To encourage those people, groups or agencies who are most affected by an issue, or that have an ability to assist in understanding or problem solving around an issue, to participate;

- To encourage an integrated approach to planning by identifying matters where a multi-disciplinary approach would be useful, and by creating opportunities for multi-disciplinary discussions and solutions; and,
- To provide a planning process which acknowledges that there may be a variety of perspectives on a number of matters and which provides a respectful and productive approach to consensus building.

3.0 Study Area

The OCP directed that "village centre plans" be created, and on first read, this would imply study areas defined by the village centre areas themselves.

Based on initial research and Community feedback, Planning staff believe that the project needs to be based on a broader Study Area, including the Dunsmuir, Qualicum Bay, Bowser and Deep Bay areas, and that it is important for this planning process to consider how these areas relate to one another. Through the process, it will become clearer as to whether there should be one Village Plan for the entire area, or perhaps a series of plans.

4.0 Scope of Work

The proposed work program consists of two main parts:

Part 1: Establishing the groundwork for village planning in Area 'H'

- Background Research
- Establishing a set of Guiding Principles Based on Sustainability
- Understanding Issues and Opportunities: What do these principles mean in the context of the Dunsmuir to Deep Bay Area? How are we currently addressing these principles? What further steps are required?
- Identifying Solutions: How can village centre and village planning help?

Part 2: Preparing Village Plan(s)

Part 1: Establishing the groundwork for village planning in Area 'H'

Step 1 Background Research

Planning staff will produce a background report that will provide the community and others a good basis from which to begin the project.

The Study will include:

- RDN planning policies related to the village centres in Area 'H';
- Other RDN planning initiatives related to village centres in Area 'H';
- Outside Agency Initiatives/Roles related to village centres in Area 'H';

- Status of current planning for village centres in Area 'H' and surrounding areas;
- A summary of consultation/feedback undertaken to date regarding the village centres and village planning;
- A summary of issues & opportunities identified to date; and,
- The purpose of the Area 'H' Village Planning Project and the Terms of Reference

The report will include information collected to date, in addition to further research and consultation with outside agencies and community interest groups.

Step 2 Establishing Sustainability Principles as Guiding Principles

Planning staff will review the work program with the Community, and ask the Community to help confirm a set of Sustainability Principles that will guide village planning.

The Regional District of Nanaimo, through its 2006 - 2009 Strategic Plan, signing onto the BC Climate Action Charter, and the Regional Growth Strategy, has committed to working to become a more sustainable region. The Electoral Area 'H' Community, through its current Official Community Plan, has adopted a Community Values statement which embraces many sustainability principles.

The RDN received support at the Open House and via the questionnaire feedback to establish a set of Sustainability Principles that would guide village planning. Most respondents indicated that the Electoral Area 'H' OCP Community Values Statement, the 2006 - 2009 Strategic Plan and the Regional Growth Strategy goals would serve as a useful basis from which to develop these principles.

Based on this support, one of the first steps in the work program will be to work with the Community to confirm a set of Sustainability Principles which will help to guide the process and provide a common ground for discussions.

Step 3 Understanding Issues and Opportunities:

Having developed as set of Sustainability Principles in Step 2, Planning Staff will now work with the Community to think about:

- What these sustainability principles mean in the context of the Dunsmuir to Deep Bay Area;
- How we (collectively) are currently addressing these principles (what is working well); and.
- What further steps or measures are desired to address these principles (what is not working as well).

Planning staff will work with the Community to provide a variety of opportunities for the community to participate in this step.

It is anticipated that this step may result in the need for additional work and/or expert opinion on topics such as:

- liquid waste infrastructure;
- water quality and quantity;
- storm water management;
- transportation systems, including roads, bus and rail systems, and walking and cycling networks;
- · green development standards; and,
- village design (aesthetics).

There is a limited budget within the project to undertake specific studies. Planning staff will work with the Community to prioritize what types of studies are required.

This step will result in a third Project report, which will summarize the issues and opportunities identified, and provide a framework for moving to the next step.

Step 4 Identifying Solutions

Having better understood the issues and opportunities for village centres planning and village planning, Planning staff will work with the Community to look at how the village centres and a Village Plan(s) can help to address the issues and opportunities identified in Step 3.

Planning staff will work with the Community to identify a process for problem solving and consensus building. It may be that working groups are formed and/or that various proposals are put together for the Community's consideration. Other approaches may also be identified at this time.

To the extent possible, staff will encourage a multi-disciplinary approach to problem solving and encourage those who are most affected by an issue to become part of the problem solving process, including residents, business operators and owners, interest groups and government agencies.

Part 2: Preparing Village Plan(s)

The second part of the project provides an important deliverable, a village plan(s) which will guide the development of village centres and which will provide a better understanding of not only the village centres, but the surrounding neighbourhoods and areas that together with the village centre form a village(s). It will become clearer as the project progresses as to whether there should be one Village Plan for the entire area, or perhaps a series of plans.

4.0 Public Consultation Strategic Plan

4.1 Background

The success of the Area 'H' Village Planning process is dependent on a comprehensive public consultation plan that enables Planning staff to work together with community members at large (residents and business owners), community interest groups, local business associations, and government agencies in a meaningful and productive way.

In preparing this Public Consultation Strategy staff have considered:

- feedback received by the Area 'H' Community at the June 2008 Open House and subsequent questionnaire feedback;
- Local Government Act requirements; and,
- the Regional District of Nanaimo Public Consultation Policy.

Community Feedback

Community feedback from the June 2008 Open House and questionnaire is in keeping with the current Electoral Area 'H' OCP Community Values Statement that requests "comprehensive public consultation" where decisions are being made regarding future development of lands and services. While "everyone" should be involved, it was noted that seniors (particularly those with mobility issues) and youth should be encouraged to participate, along with non-property owners. A number of specific community organizations were identified as well. Several respondents noted a need for Resident Associations in the area.

The Beacon magazine is noted as a primary source of information sharing for the Area 'H' community, and staff will explore opportunities to work with this publication. In addition, while respondents identified a wide range of communication methods, a preference towards open houses, newsletters, weekday or weeknight meetings, e-mail and the internet was indicated. Staff are conscious that not all residents have access to the internet and that opportunities for personal and community discussion are vital.

Local Government Act Requirements

It is anticipated that the Village Plans produced through this project will need to be incorporated into the current Electoral Area 'H' Official Community Plan through an OCP amendment process. Amendments to the Regional Growth Strategy may also be required.

The Local Government Act requires that during the development of an amendment of an Official Community Plan, the Regional District, must, at a minimum, provide one or more opportunities it considers appropriate for consultation with persons, organization and authorities it considers will be affected. Furthermore, the Regional District must specifically consider whether consultation is required with the Board of any regional district that is adjacent to

the area covered by the plan, the council of any municipality that is adjacent to the area covered by the plan, first nations, school district boards, greater boards and improvement district boards and the Provincial and Federal governments and their agencies.

The Regional District of Nanaimo Public Consultation Policy

The Regional District of Nanaimo Consultation Policy provides a framework to ensure that a comprehensive approach is undertaken with respect to public consultation. In addition to community feedback and *Local Government Act* considerations, Planning staff referred to this policy in establishing guiding principles, communication methods, and an overall consultation schedule.

4.2 Guiding Principles for Public Consultation

The following principles will help to guide how public consultation is carried out:

- Opportunities for input throughout the process will be provided for any person, group or agency likely to be affected by this project;
- People, groups or agencies who are most likely to be affected by an issue or those who have an ability to help understand or problem solve will be encouraged to participate;
- Efforts will be made to reach those segments of the population who may be under-represented (e.g. youth, seniors with mobility issues, non-property owners);
- Opportunities for meaningful involvement will be provided and open and informed discussions will be encouraged;
- All positions and input received will be considered and participants will be encouraged to work towards broad-based consensus wherever possible, recognizing that at the end of the project, it may be that not all input can and will be accommodated;
- The different characteristics and ability of the community will be considered and taken into account:
- The integrity of broad public involvement is paramount to the process and must not be superseded by any individual or interest group;
- Interdepartmental and interagency consultation and cooperation will be encouraged:
- Feedback on how public input is being used either at a staff, Committee or Board level and how the public will be affected, will be provided in a timely manner;
- Evaluation components will be used throughout the process to assist staff in learning, making improvements and ensuring proper use of resources; and,
- The project will meet and exceed all required consultation requirements of the Local Government Act.

4.3 The Use of a Community-Based Project Committee

Given the size of the Study Area and the scope of the issues involved, at the onset of the project a Community-Based Project Committee will be established made up of a broad cross-section of community interests.

The main purpose of the project committee is to work with RDN Planning staff to carry out the public consultation process and to provide advice, by:

- Helping to communicate about the project to the community at large and to the diverse interest groups which function within the community;
- Helping to communicate community issues and ideas to RDN staff;
- Assisting RDN staff to identify the most effective ways of encouraging broad community participation, particularly with respect to 'harder to reach' members of the community and people or groups who are most affected by a particular issue; and,
- To act as a 'sounding board' for project ideas, recognizing that the Committee
 does not speak for the Community at large, and that at each key stage in the
 project, there will be an opportunity for the Community at large to have input
 into the process.

5.0 Input from Agencies and Organizations

The following agencies and organizations will receive formal referrals from the Regional District of Nanaimo with respect to the Area 'H' Village Planning Project.

Local Government	Provincial Agencies	
Comox Valley Regional District	Ministry of Community Development	
	Ministry of Transportation and Infrastructure	
	Ministry of Environment	
	Ministry of Forests and Range	
	Ministry of Agriculture and Lands	
	Ministry of Energy, Mines and Petroleum	
	resources	
	Integrated Land Management Bureau	
	Agricultural land Commission	
Federal Agencies	First Nations	
Fisheries and Oceans Canada	Qualicum First Nation	
Canadian Wildlife Service	Fort Nelson First Nation	
Transport Canada		
Other Government Agencies		
School District 69		
Vancouver Island Health Authority		
Deep Bay Waterworks District		
Bowser Waterworks District		
Qualicum Bay-Horne Lake Waterworks		
District		
British Columbia Hydro		
Terasen Gas		

In addition to the above-noted agencies, other groups and service providers will be consulted as part of the broader consultation process.

6.0 Public Consultation Schedule

The following table outlines the schedule of public events and publications and sets out the key elements of each step in the Electoral Area 'H' Village Planning project. While efforts have been made to anticipate time requirements and the most effective consultation methods, flexibility will be required to adjust or fine-tune this schedule in response to emerging issues or opportunities.

April/May 2008	Background Research and Field visits
	Initial Community Outreach
	Advertise June Open House
	Development website presence
June 2008	June 9, 2008 Community Open House
	Community Questionnaire
July /August 2008	Draft Project Terms of Reference
	Conduct further Community Outreach (focus on identifying and contacting community interest groups)
	Provide project update to interdepartmental staff
	Agency Contact and Interviews – send introductory correspondence and initiate contact with staff members of provincial/referral agencies with planning/management responsibilities in the plan area;
	Project Report #1 (Background Study) - complete and make available on-line
	Community-Based Project Committee – draft proposed Terms of Reference, and Committee development process
	Develop media strategy by RDN staff (The Beacon, PQ News and the RDN Website as the primary advertising sites)
	Introductory Newsletter – general information about the project, outline schedule of proposed events, invitation to 1 st public meeting. Direct mail to all property owners.
	Advertisement in local papers, website and postings in area for open house/meeting
September	Project Open House/Meeting – to review the background report, work program and present an overview of how community members can be involved in the process, including proposed Project Committee – announce upcoming workshop date.
	Summarize Public Meeting/Open House information & post results on website
	Begin Preparing background materials required for upcoming public workshop.

	Advertisement in local papers, website and postings in area for public workshop
October	Project Committee – Introductory Meeting & preparation for 1 st public event.
	Public Workshop: to establish Guiding Principles for Village Planning based on sustainability & to begin identifying key issues & opportunities
	Summarize community feedback/results and make information available to workshop participants & community at large
	Begin preparing discussion papers/background materials required for next public workshop
	Advertisement in local papers, website and postings in area for public workshop
November/December 2008	Project Committee Meeting — Project Update & Preparation for upcoming workshop(s)
	Newsletter #2 - project update, including results of project workshop #1, and notice of upcoming workshop.
	Project Workshop(s): Understanding issues & opportunities & developing a framework for working on planning solutions (including who needs to be involved/what work is required)
	Summarize community feedback/results and make information available to workshop participants & community at large
	Identify further studies required & draft terms of reference for work to be outsourced.
	Initiate preparation of additional research/planning studies
	Begin preparing discussion papers/background materials required for next step
January 2009	Project Committee Meeting - Project Update & Preparation for upcoming public events/notices
	Newsletter #3 - project update, including results of project workshop #2 and notice of upcoming public event.
	Advertisement in local papers, website and postings in area for public event.
	Begin preparing discussion papers/background materials required for next step

February/March	Public event (tbd) - Identifying solutions - how can Village Centres and village planning help? Examining options/solutions/approaches		
	Summarize community feedback/results and make information available to participants and community at large		
	Project Committee Meeting - Project Update		
	Begin Drafting Village Plan(s) documents, including proposed amendments to the OCP and RGS (if applicable)		
	Advertisement in local papers, website and postings in area for public event.		
April	Project Committee Meeting - Project Update		
	Public Open House - Draft Village Planning Review		
	Newsletter #4 - provide update on OCP including next steps		
May	Public review & Revisions to Draft		
June-July	Initiate Bylaw Adoption Process		
September	Adopt Village Plan and amend OCP		

5.0 Roles and Responsibilities

The Role of the General Public is to provide input into the development of village centres and village planning in Area 'H' by helping to confirm guiding principles for village planning, and by identifying how the village centres and village planning can help to address planning issues and solutions. Once village plan(s) are completed, it is anticipated that the general public will provide feedback on a proposed amendment to the Official Community Plan for its area through submission and at public hearings.

The Role of the **Electoral Area Director** is to provide situational leadership throughout the community planning process by chairing, facilitating, and/or presenting at public events, and reporting to the RDN Electoral Area Planning Committee and Board on the process as required.

The Role of the Electoral Area Planning Committee is to review the Project and final Plans from a regional and sub-regional perspective and make recommendations to the RDN Board on OCP or RGS amendments which may result from the project.

6.0 Resources and Budget

One full-time staff equivalent and mapping resources will be assigned to the project through to completion. The Community Planning Budget for 2008 includes funds to cover costs associated with the public consultation process, including mapping services, public processes, mailings, advertising, and building rentals.

The cost of hiring consultants to conduct additional studies during the project is allocated in the 2008 - 2009 RDN Community Works Fund Budget.

7.0 Final Product and Monitoring

The final product will be an amendment to the Electoral Area 'H' Official Community Plan, as a result of the production of one or more village plan(s). The OCP amendment will reflect the vision and goals of the people who live in the area and the policies and/or regulations of the region and senior levels of government.

The process will be evaluated pursuant to the successful completion of the consultation requirements specified in the *Local Government Act*, public consultation policies adopted by the RDN, and the process outlined in this Terms of Reference.

Appendix 1 Location of Area 'H' Village Centres and Surrounding Context

